Healthy Aging in Place

Environmental Scan Watrous, Saskatchewan

June 2013



SASKATCHEWAN POPULATION HEALTH AND EVALUATION RESEARCH UNIT

The Saskatchewan Population Health and Evaluation Research Unit (www.spheru.ca) is a multidisciplinary research unit affiliated with the University of Saskatchewan and the University of Regina. SPHERU engages in population health research, which is the study of social factors that contribute to the well-being of various groups within a population.

Utilizing the social determinants of health, SPHERU takes action to address social inequities. SPHERU's focus is on population health intervention research where we examine the influence of changes to policies, programs or other actions on the determinants of health. SPHERU is committed to conducting leading edge policy-relevant research, done in collaboration with policy makers and communities across Saskatchewan, Canada.

Our population health researchers come from a range of disciplines and have conducted research throughout Saskatchewan. Our research is conducted at our offices in Regina (University of Regina), Saskatoon (University of Saskatchewan) and at the Prince Albert Campus of University of Regina.







This research was supported by funding from the Saskatchewan Health Research Foundation

Acknowledgements

This project document was prepared by researchers at the Saskatchewan Population Health and Evaluation Research Unit (SPHERU). We wish to thank the Saskatchewan Health Research Foundation (SHRF) for their financial support and gratefully acknowledge the community partners, Noreen Johns and Murray Westby, for their insight and contributions. We also wish to acknowledge the support of the student research assistants who contributed to this study: Caitlin Cottrell (2011); Laura Willcocks (2011); Andreea Badea (2012); Amanda Kirby-May (2012); and Carolyn Tran (2012).

Team members on the study include researchers from:

University of Regina

Bonnie Jeffery, Social Work/SPHERU Shanthi Johnson, Kinesiology & Health Studies/SPHERU Nuelle Novik, Social Work/SPHERU

University of Saskatchewan

Sylvia Abonyi, Community Health & Epidemiology/SPHERU Diane Martz, Director of Research Ethics/SPHERU Juanita Bacsu, SPHERU Sarah Oosman, SPHERU

Suggested citation:

Jeffery, B., Bacsu, J., Oosman, S., Abonyi, S., Martz, D., Novik, N., & Johnson, S. (2013). *Healthy Aging in Place: Environmental Scan, Watrous, SK*. Universities of Regina and Saskatchewan: Saskatchewan Population Health & Evaluation Research Unit.

For more information, please visit: www.spheru.ca

Table of Contents

Background to the Study	1-3
Executive Summary	4
Key Findings	4
Introduction to Watrous	5-6
Town of Watrous	5
Location and Geography	6
Demographic Overview	7-11
Overall Population	7
Age	7
Children	8
Youth	8
Adults	9
Seniors	9
Gender	10
Marital Status	11
Housing	12
Owned and Rented Housing	12
Housing Types	
Housing Characteristics	
Employment	13-15
Industry	
, Unpaid Work	
Income	
Occupations	15
Education	16-17
Educational Attainment	
Areas of Post-Secondary Education	17
Schools	
Healthcare	
Saskatoon Health Region	18
Health Services	
Leisure Time	19
Parks	19
Recreation, Sports & Fitness	19
Arts & Culture	19
Lifestyle	
, Seniors' Centre	
Community Organizations	
Community Services	
References	
Appendices	

Background to the Study

This research is part of the *Healthy Aging in Place* (Jeffery, et al., 2011) project, which was initiated in 2010 by the Saskatchewan Population Health and Evaluation Research Unit (SPHERU). *Healthy Aging in Place* is a longitudinal study that examines the supports and barriers of healthy aging for rural and northern Aboriginal and non-Aboriginal seniors. The research currently focuses on the rural communities of Watrous, Wolseley, and Young and the northern community of Île-à-la-Crosse, Saskatchewan.

Canada's population is aging rapidly, and the number of older adults is expected to increase exponentially over the next few decades. In the 1920s and 1930s, seniors accounted for only 5% of the Canadian population but by 2005 this proportion increased to 13.1% (Turcotte & Schellenberg, 2006). In 2036, the senior population of Canada is expected to reach 24.5% of the total population; currently 22.6% of seniors are living in rural areas (Turcotte & Schellenberg, 2006).

Aboriginal populations are also experiencing increasing trends towards aging as life expectancy has been increasing and as fertility rates have been decreasing (Statistics Canada, 2003a; Wilson, Rosenberg, & Abonyi, 2011). Between 2001 and 2006 there was a 43% increase in the number of Aboriginal adults aged 65 years and older (Statistics Canada, 2008). Aboriginal seniors aged 65 years and older are projected to more than double between 2001 and 2017 to almost 7% of the total Aboriginal population. Currently Aboriginal seniors make up less than 5% of the overall Aboriginal population (Statistics Canada, 2003b).

In Canada, Saskatchewan has the highest rate of centenarians born in 1911 or earlier compared to other provinces at 320 individuals or 0.03% of the total population (Statistics Canada, 2012a). It is important to note that older adults living in remote and northern communities experience unique health challenges compared to older adults residing in urban communities.

The information in this report is guided by a population health approach which recognizes that a range of factors influence healthy aging. These include, for example, socioeconomic status, social support, physical environment, access to services, health practices and coping skills, gender, and culture (PHAC, 2011).

Background to the Study

Gender plays a significant role in health outcomes in rural communities. Recent studies indicate that in comparison to urban seniors and rural senior women, rural senior men are often disadvantaged in terms of having shorter life expectancies (DesMeules & Pong, 2006) higher suicide rates (Alston, 2012; Australian Bureau of Statistics, 2001), higher injury rates (Amshoff & Reed, 2005), experience poorer health (Australian Institute of Health and Welfare, 2010), allow illness to progress longer, and take fewer preventative measures (Denner, 2009). Elderly rural women report an increased prevalence of arthritis/rheumatism, hypertension (Statistics Canada, 1999), diabetes (DesMeules & Pong, 2006), and skin cancer (Brown, Young, & Byles, 1999) compared to elderly urban women.

Women often play an important role in supporting the healthy aging of seniors, especially in terms of **caregiving**. In Canada, it is estimated that 70% of all caregivers are female (Bedard, Koivuranla, & Stuckey, 2004).In rural areas, it is estimated that informal caregivers provide 80-90% of care for seniors (Fast, Keating, Otfinowski, & Derksen, 2004). Even with a network of friends and family, the care of an elder is usually undertaken by one person, most often a female family

member (Armstrong, et al., 2003; Fast, et al., 2004) who is a daughter (Bedard, et al., 2004). Previous reports indicate that Aboriginal people aged 50 years or older have higher overall care requirements when compared to the general Canadian population and often rely more on informal care provisions to address their health concerns (Buchignani & Armstrong-Esther, 1994; Wilson, et al., 2011). Older Aboriginal women are more likely than Aboriginal men and non-Aboriginal older adults to provide care for another senior as well as for two or more children (Wilson, et al., 2011). Many of these Aboriginal caregivers spend more than 30 hours on unpaid childcare when compared with non-Aboriginal caregivers (Wilson, et al., 2011).

There are a number of social aspects of peoples' lives that can influence their health including housing and income (Halfon, Larson, & Russ, 2010). Rural seniors often experience challenges in terms of adequate **housing** in comparison to urban seniors (CMHC, 2003). In addition, Aboriginal people were much more likely to live in dwellings requiring major repair in comparison to non-Aboriginal populations (Statistics Canada, 2003b).

Background to the Study

Lower levels of **income** can impact healthy eating, it can influence access to uninsured health care and also play a role in selfreported health status (Statistics Canada, 1999). The Public Health Agency of Canada (2004) reported that seniors in the very poor income group are more likely to report fair or poor health compared to those in a high income group. Aboriginal people living in Canada experience lower employment rates and higher unemployment rates than non-Aboriginals (Smylie, 2008; Statistics Canada, 2003b) both of which further influence health and health outcomes. **Education** is also an influence on health as it can affect subsequent levels of employment and income (National Rural Health Alliance, 2011) and further influence health and health outcomes across the lifespan and into older adulthood (Prus, 2007). Food security and access to affordable health promotion programming are all affected by education, employment and income (Halfon, et al., 2010).

Objectives

The objectives of the environmental scan include:

- 1) provide baseline information on service, resource and program availability for seniors;
- 2) assess current aging demographic trends;
- 3) contribute to understanding the healthy aging strengths, challenges and needs for rural and northern Aboriginal and non-Aboriginal seniors.

Executive Summary

The *Healthy Aging in Place: Watrous Environmental Scan* provides an overview of the demographic profile, services and supports available to seniors living in the rural town of Watrous, Saskatchewan, Canada. More specifically, the goal of this environmental scan is to help identify the existing supports and service gaps for older adults living within the community.

This environmental scan is part of a larger study being conducted by SPHERU entitled, *Healthy Aging in Place: Improving Rural and Northern Aboriginal and Non-Aboriginal Seniors' Health through Policy and Community-level Interventions.* The study looks at the family, community and policy supports that enable rural and northern seniors to remain within their homes and communities to age. Through interviews and consultations, this study is being conducted over three years to track the changing health needs of seniors over the aging process.

Data in this environmental scan was compiled from the Saskatchewan Ministry of Health, Statistics Canada Census information, and other available information sources such as the Town of Watrous website. Where possible, information was included from the 2011 Statistics Canada census, however, not all community specific census data was available during the preparation of this report. Ministry of Health (2012) data was used in addition to census data as it provides population information about individuals who have registered health cards in the community of Watrous.

Key Findings

- Since 2006, the Watrous population has increased by 1.5% which is less than the provincial growth of 8.7%
- The percentage of seniors (22%) in Watrous is considerably higher than the provincial percentage (14%)
- The percentage of homes in need of major repairs is lower than for the province
- The Watrous household income was lower compared to provincial household income

- Overall, men earn a higher income than women and the wage gap is higher than for the province
- More than one-quarter of Watrous residents reported providing unpaid care for seniors
- Overall, Watrous residents have completed a lower level of education than for the province
- A higher percentage of Watrous residents have completed apprenticeship or trades education than for the province

Introduction to Watrous



Town of Watrous

Watrous is known for its agricultural economy and the nearby mineral waters at Manitou Lake (Town of Watrous, 2007). The community is located in north-central Saskatchewan and is situated between highway # 1 and highway #16 (Town of Watrous, 2007). There are approximately 2,095 people residing in the town of Watrous (Ministry of Health, 2012).

The Town of Watrous was established in 1906 and became incorporated as town in 1909 (Town of Watrous, 2007). Since Watrous was known as a thriving community on the Grand Trunk Pacific Railway (GTPR), the town was named after the general manager of GTPR, Frank Watrous Morse (Town of Watrous, 2007).

Introduction to Watrous

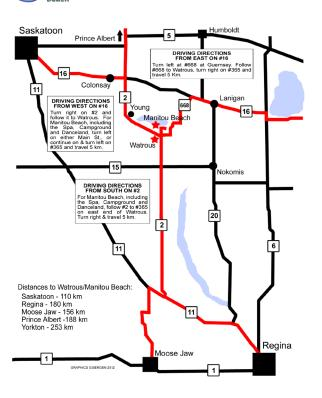
Location and Geography

Watrous is located in north-central Saskatchewan (Town of Watrous, 2007). The town is situated on highway #2 and highway #365, which connects to two major highways, the Trans Canada Highway (Hwy #1) and the Yellowhead Highway (Hwy #16) (Town of Watrous, 2007). Watrous is located near the communities of Manitou Beach, Young and Lanigan and is 110 km south-east of Saskatoon and 180 kilometers north of Regina (Town of Watrous, 2007).

Watrous belongs to the rural municipality of Morris (R.M. of Morris), which spans 847.16 square kilometers of land (Statistics Canada, 2012b). The town itself covers 11.17 square kilometers of land (Statistics Canada, 2012c).



WATROUS - MANITOU BEACH HOW TO GET HERE



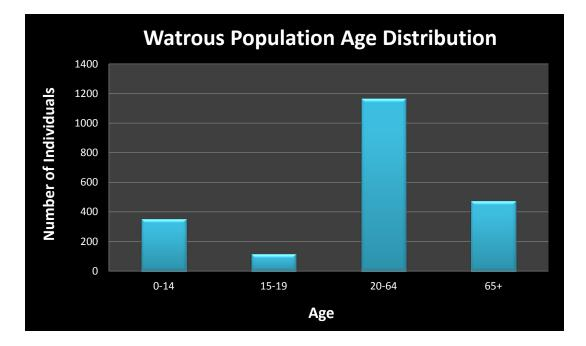
Town of Watrous, 2012

Population Overview

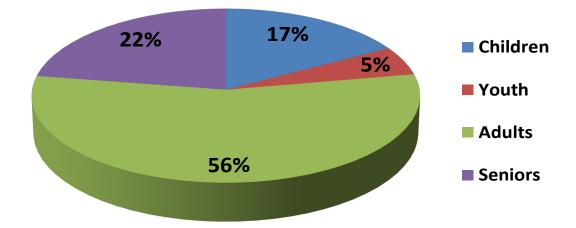
Watrous has approximately 2,095 residents (Ministry of Health, 2012). The number of residents in Watrous has increased by about 1.5% compared to the population in 2006, which was 2,063 (Ministry of Health, 2006). This growth is less than the 8.7% increase in the Saskatchewan population from 2006 to 2012. The community's population density is 166.2 people per square kilometer (Statistics Canada, 2012c).

Age

Approximately 78% of the population in Watrous are adults and seniors which is slightly higher than 74% for the provincial population (Ministry of Health, 2012). The median age in Watrous is 45.5 years which is seven years higher than the provincial median age of 38.2 years (Statistics Canada, 2012c).



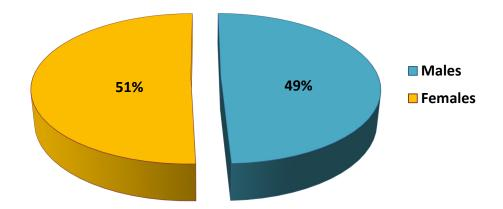
Residents of Watrous



Children (0-14 years)	Almost one-fifth of the population are children age 0-14. Children make up 17% of the total population in Watrous; a slight increase from 2006 when children represented 16% of the population (Ministry of Health, 2012, 2006). This is slightly lower than the population of Saskatchewan children age 0-14 (19%).
Youth (15-19 years)	Youth (age 15-19) represent 5% of the total community's population (Ministry of Health, 2012). This age group has declined from 2006 when youth accounted for 7% of the population (Ministry of Health, 2006). This is comparable to the proportion of youth (7%) in the overall Saskatchewan population. When children and youth populations are combined, they account for approximately 22% of the total population in Watrous (Ministry of Health, 2012).

Adults (20-65 years)	Over one half (55%) of the community's population is comprised of adults between the ages of 20 and 64; slightly lower than the 60% of the Saskatchewan population in this age category. This is a small increase from 2006 where adults made up 53% of the Watrous population (Ministry of Health, 2012, 2006).
Seniors (65 years and over)	Seniors account for approximately 22% of the community's total population (Ministry of Health, 2012). This is a slight decline from 2006 when seniors represented 24% of the population of Watrous (Ministry of Health, 2006). The percentage of seniors living in Watrous is considerably higher than the provincial percentage for this age category (14%).
	In 2012, the dependency ratio for Watrous was 80% which is a considerable decline from the 87% dependency ratio in 2006. The 2012 ratio, however, is still considerably higher than the 67% dependency ratio for the province overall. This is a crude measure of the percentage of the child, youth and senior population that is most likely to be socially or economically dependent on the working age population (aged 20 to 64).
	A higher dependency ratio may put additional demands on the health and other support services in the community and therefore may influence availability and accessibility of these services (Irvine, Quinn, & Stockdale, 2011).

Watrous Population by Gender



Gender

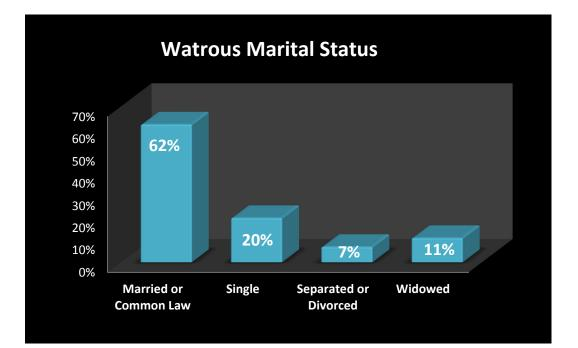
The number of females and males in Watrous is relatively similar. For example, females represent 51% of the total population and males make up 49% of the population (Ministry of Health, 2012). This has changed slightly from 2006 when approximately 52% of the total population was female and 48% of the total population was male (Ministry of Health, 2006).

In Watrous, there are slightly more male children than female children (ages 0-14) and more female youth than male youth (ages 15-19) (Ministry of Health, 2012). There are more female seniors than male seniors as the population in Watrous ages (Ministry of Health, 2012).

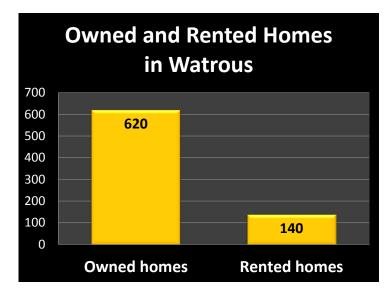
Overall, women in Watrous are slightly older than men; a situation similar to the provincial distribution. The median age for women living in Watrous is about 47 years compared to the provincial median age of 39 years. For men in Watrous the median age is about 44 years old compared to 37 years old for the province as a whole (Statistics Canada, 2012c).

Marital Status

The majority (62%) of those 15 years and older in Watrous are married or living common law; a higher percentage than the 58% of the overall Saskatchewan population who are married or living common law (Statistics Canada, 2012c). Those who are single represent 20% of the population compared to the provincial percentage of 28% (Statistics Canada, 2012c). Approximately 7% of Watrous residents are separated or divorced and 11% are widowed (Statistics Canada, 2012c). The percentage of those who are separated or divorced is the same for the province; however, there is a higher percentage of widowed persons in Watrous than in the overall Saskatchewan population (6%).



Housing



Owned and Rented Housing

In 2006, Watrous had almost four and a half times more owned homes than rented homes (Statistics Canada, 2007). For example, 620 homes were owned and only 140 homes were rented in 2006 (Statistics Canada, 2007).

Housing Types

In 2011, single detached homes made up the majority of housing in Watrous representing approximately 76% of occupied private dwellings (Statistics Canada, 2012c). Watrous residents were less likely to live in the following types of housing: semi-detached house (8%), apartment buildings with less than five storeys (8%), row housing (4%), moveable housing (2%), and apartment duplex (2%) (Statistics Canada, 2012c).

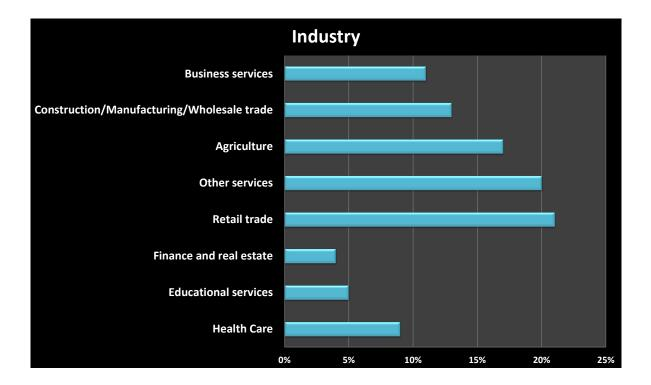
Housing Characteristics

A large portion of housing in Watrous is at least a quarter century old (Statistics Canada, 2007). Approximately 655 houses in Watrous were built before 1985 in contrast to the 110 houses built between 1986 and 2006 (Statistics Canada, 2007). In Watrous, occupied housing is well maintained and in 2006, only 9.2% of homes required major repairs compared to the 10.5% of provincial homes in need of major repairs (Statistics Canada, 2007).

Employment

Industry

In 2006, approximately 21% of the labour force 15 years and older worked in retail trade (Statistics Canada, 2007). The second largest industry was other services (19%) which included services related to: repair and maintenance of appliances and vehicles; personal care services; and organizational work that promotes social and political causes (Canadian Industry Statistics, 2011). The third largest industry in Watrous was agriculture (17%), followed by construction, manufacturing and wholesale trade (13%), business services (11%), health care and social services (9%), educational services (5%), and finance and real estate (4%) (Statistics Canada, 2007).



Employment

Unpaid Work

The proportion of Watrous residents over the age of 15 who reported looking after children without pay was slightly less than the Saskatchewan percentage (39% compared to 41%). Those reporting unpaid care or assistance to seniors, however, was higher for Watrous residents than for Saskatchewan residents overall (27% compared to 22%). Furthermore, a much higher percentage of women in Watrous than in Saskatchewan reported these unpaid caregiving responsibilities (68% compared to 58%).

Income

In 2005, the median income for all Watrous *households* was \$41,752 (Statistics Canada, 2007). This was slightly lower than the provincial median income for all households, which was \$46,705 (Statistics Canada, 2007).

In 2005, couple households with children had the largest median income in Watrous at \$74,844 and couple households without children had the second largest median income at \$51,150 (Statistics Canada, 2007). One person households had the lowest median income in Watrous at \$18,667, which was lower than the provincial median of \$23,122. Median incomes for couple households with and without children in Watrous also were lower than their comparable provincial median incomes (\$76,494 and \$57,994 for Saskatchewan respectively) (Statistics Canada, 2007).

The median income for all *persons* over the age of 15 in Watrous is only slightly less than the provincial median income (\$23,005 compared to \$23,755) but there are differences in the median incomes for women and men. Men living in Watrous earned a median income of \$33,596 which is about twice as much as the \$16,713 median income earned by women. For Saskatchewan overall, the median income for men is \$29,589; approximately 49% higher than the \$19,873 median income for women (Statistics Canada, 2007).

Employment

Occupations

In 2006, the largest occupation in Watrous was sales and service, which made up 25% of all occupations in the town (Statistics Canada, 2007). The second largest occupations in the community included business, finance and administration (18%), and trades, transport and equipment (16%) (Statistics Canada, 2007). Other occupations in Watrous included: primary industry (11%); management (10%); social science, education, government and religion (8%); health (5%); natural and applied sciences (4%); processing, manufacturing and utilities (2%), and art, culture, recreation and sport (1%) (Statistics Canada, 2007).



Education

Educational Attainment

In 2006, approximately 76% of Watrous residents 15

years and older had completed some level of education which is slightly higher than the provincial percentage of 70% (Statistics Canada, 2007). About one-third (31%) of Watrous residents had completed high school or equivalent education, 16% had trades or apprenticeship education, and 14% had college or non-university diploma education (Statistics Canada, 2007). A smaller percentage of individuals had completed university level education: 5% had university education below a bachelor level and 11% had university level education at or above a bachelor level (Statistics Canada, 2007).

Watrous has a higher percentage of those with either high school education or trades and apprenticeship education than the provincial population (27% and 11% for Saskatchewan respectively).

Less than one-third of Watrous residents between the ages of 35 and 64 had completed high school education (29%). Other educational levels included: apprenticeship, trade or diploma (17%), college certificate or non-university diploma (19%), university certificate below bachelor level (4%), and university certificate or degree (14%). This is a similar pattern for those individuals from 25 to 34 years old where 29% had completed high school education, 29% completed apprenticeship or trade certificate, 17% completed college certificate or non-university diploma, 6% completed university certificate below bachelor level, and 14% completed university certificate or degree (Statistics Canada, 2007).

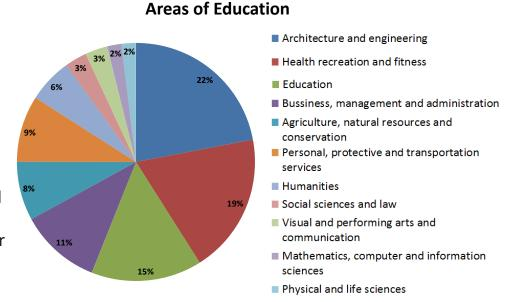
Overall, there were slightly more females than males who had completed some level of education (Statistics Canada, 2007). A larger number of females than males had completed high school education, college certificate or non-university diploma, university certificate below bachelor level, and university certificate of degree (Statistics Canada, 2007). Males outnumbered females in apprenticeship or trades education (Statistics Canada, 2007).

More females than males between the ages of 35 and 64 years had completed high school education, college certificate or non-university diploma, or university certificate or degree. A higher number of males age 25 to 34 years had completed trades and apprenticeship education than their female counterparts (Statistics Canada, 2007).

Education

Areas of Post Secondary Education

In 2006, less than one half (45%) of Watrous residents had completed post-secondary education; slightly higher than the Saskatchewan percentage of 43% (Statistics Canada,



2007). Of those who had completed this level of education the major area of studies includes: architecture and engineering (22%); health, recreation and fitness (19%); education (15%); business, management and administration (11%); agriculture, natural resources and conservation (8%); personal, protective, and transportation services (9%); humanities (6%); social sciences and law (2%), visual and performing arts and communication (3%); mathematics, computer and information sciences(2%), and physical and life sciences (2%) (Statistics Canada, 2007).

Schools

There are several schools in Watrous. Children from the ages of three to four are able to go to Watrous Co-operative Nursery School (Town of Watrous, 2007). Watrous also has an elementary school

and a secondary school, which belong to Horizon School Division #205 (2009a). Watrous Elementary School provides education for students in kindergarten to grade seven and has an enrollment of approximately 233 students (Horizon School Division #205, 2009a). The secondary school is Winston High School which provides grade eight to grade 12 education (Horizon School Division #205, 2009b). There are approximately 167 students attending Winston High School (Horizon School Division #205, 2009b). Lastly, residents may be able to attain post-secondary education at Carleton Trail Regional College which offers education in various areas such as nursing and electrician programs (Town of Watrous, 2007).

Health Care

Saskatoon Health Region

The Saskatoon Health Region (SHR) serves approximately 30% of Saskatchewan's population and provides services to various communities including urban, rural, and First Nations communities (Saskatoon Health Region, 2013a). Watrous is one of the communities served by SHR (SHR, 2013a). The region covers 34,120 square kilometers and serves approximately 318,000 people in the area (SHR, 2013a).

SHR includes more than 75 health facilities, including: 10 hospitals; 29 long term care facilities; primary health care centres; public health centers; and mental health and addiction centers (SHR, 2013a). The health region is the largest employer in the province and is a major site for health research and training (SHR, 2013a).

Health Services

Watrous District Health Complex is the community's hub for health services (SHR, 2013a). The complex is home to Watrous Hospital and the Manitou Lodge long term care home, which was recently added to the hospital in 2012 (SHR, 2013a). Watrous Hospital provides outpatient services to the

community's residents which include: lab and x-ray services; dressing changes; public health; addiction services; and home care (SHR, 2013a). The hospital had been closed since August 2011 due to a physician shortage and residents requiring emergency or inpatient treatment were transported to other larger centres within SHR for care (Saskatoon Health Region, 2013a). Recently, the Watrous Hospital reopened on January 15, 2012 with emergency services and acute care beds (Saskatoon Health Region, 2013b). Watrous currently has four family physicians including Drs. Latakgomo, Aktar, Rysbergen and Smit (SHR, 2013b).

Other health services are available to Watrous residents. There is a medical clinic, and a dental clinic with two dentists (Town of Watrous, 2007). There are 62 housing units for seniors which are managed by the Watrous Housing Authority (Town of Watrous, 2007). Residents are able to access massage therapy, physiotherapy and chiropractic services in the community (Town of Watrous, 2007).



Leisure Time

Parks

There are four parks and two playgrounds in the community. Residents are able to access the Kinsmen Park and the Cenotaph

Park, and children in the community can have fun at both the School Playground and the Beach Playground (Town of Watrous,



2007). There are also two parks located at Manitou Beach, the Manitou & District Regional Park Campgrounds and Wellington Park (Town of Watrous, 2007; Watrous Manitou Marketing Group, 2011).

Recreation, **Sports & Fitness**

There are various sport and fitness facilities in Watrous. The community has an arena, curling rink, swimming pool, golf, sports grounds and ball diamonds (Town of Watrous, 2007). Like other rural communities, the Watrous Centennial Arena is the hub for winter sport activities such as hockey and skating and the sports grounds are used for summer activities such as

ball, football, and track and field (Town of Watrous, 2007). The local schools also offer sports activities for children and youth in Watrous (Horizon School Division #205, 2009a, 2009b).

There are other amenities residents can access including Manitou Beach, Danceland, bowling and mini-golf (Town of Watrous, 2007; Watrous Manitou Marketing Group, 2011). Local parks are also geocaching sites which are great for those who wish to view local attractions while walking or hiking (Watrous Manitou Marketing Group, 2011).

Arts & Culture

Tourism in Watrous has a wide variety of art and cultural attractions including: the Jubilees Choral Group; Watrous School of Dance; and the theatre group, Saltwater Players (Town of Watrous, 2007). The community takes pride in its



local artists and their work can be viewed at Artist Gallery (Watrous Manitou Marketing Group, 2011). There are several activities in the community including: the annual FunRun Car Show; the movie drive in during the summer months; Last Mountain Lake Bird Sanctuary to view wildlife; or view the beautiful stained glass windows at All Saints Anglican Church (Watrous Manitou Marketing Group, 2011).

Lifestyle

Community Organizations

Watrous is home to numerous community groups and organizations. There are various sports clubs which cover a wide range of sport interests for all ages such as: bowling;

swimming; hockey; curling; skating; judo; and ball (Town of Watrous, 2007). Arts clubs in Watrous include: Communities in Bloom; Jubilee Choral Group; Music for Young Children; Watrous Arts Council; Watrous Music Festival; and Watrous School of Dance (Town of Watrous, 2007).

There are other clubs which cover different interests such as the: Catholic Women's League; Anglican Church Women; Open Door Club; United Church Women; Watrous Wildlife Federation (gun club); and an exercise fitness group known as ZUMBA (Town of Watrous, 2007). Other community organizations in Watrous include the: Rotary Club; Watrous Kinsmen; and Watrous Kinettes (Town of Watrous, 2007).

Community Services

There a variety of community services available in Watrous. Vital services in town include: the Watrous Fire Department; R.C.M.P. services, and; Ambulance (Town of Watrous, 2007).

In addition to these services, residents are also able to access the: Watrous Housing Authority; municipal services; various churches; and numerous health services (Town of Watrous, 2007).

Seniors' Centre

Watrous has the Senior Citizen's Club for older adults in the area (Town of Watrous, 2007). Activities at the

seniors' centre include card games, social interaction, music and other forms of entertainment.





References

Jeffery, B., Bacsu, J., Martz, D., Johnson, S., Novik, N., & Abonyi, S. (2011). The role of Social systems in the health of seniors living in rural Saskatchewan: Pilot project report. Regina, & Saskatoon, SK: Saskatchewan Population Health Evaluation Research Unit.

- Ministry of Health (2012). Saskatchewan. *Covered population 2012*. Retrieved from, http://www.health.gov.sk.ca/covered-population-2012
- Ministry of Health (2006). Saskatchewan. *Covered population 2006*. Retrieved from, http://www.health.gov.sk.ca/covered-population-2006
- National Rural Health Alliance Inc. (2011). *Fact Sheet 28: The determinants of health in rural and remote Australia.* Retrieved from, http://nrha.ruralhealth.org.au/cms/uploads/factsheets/Fact-Sheet-28-health-determinants.pdf
- Prus, S.G. (2007). Age, SES, and health: A population level analysis of health inequalities over the lifecourse. *Sociology of Health & Illness*, 29(2), 275-296.
- Public Health Agency of Canada [PHAC]. (2011). *What determines health?* Retrieved from, http://www.phac-aspc.gc.ca/ph-sp/determinants/index-eng.php
- Public Health Agency of Canada [PHAC]. (2004). Reducing health disparities Roles of the health sector: Discussion paper. Health Disparities Task Group of the Federal/Provincial/ Territorial Advisory Committee on Population Health and Health Security. Retrieved from, http://www.phac-aspc.gc.ca/ph-sp/disparities/ddp-eng.php
- Saskatoon Health Region (SHR). (2013a). Saskatoon Health Region. Retrieved from http://www.saskatoonhealthregion.ca/
- Saskatoon Health Region (SHR). (2013b). *Watrous Hospital to reopen January 15, 2013*. Retrieved from www.saskatoonhealthregion.ca/news_you_need/media_centre/media/2013/ news_01082013tm.
- Smylie, J. (2008). The Health of Aboriginal Peoples. In Social Determinants of Health: Canadian Perspectives, 2nd Edition. R. Dennis (Ed.) (pp. 280-301). Toronto: Canadi an Scholars' Press Inc.
- Statistics Canada. (2012a). Centenarians in Canada: Age and sex, 2011 Census. Ottawa, ON: Statistics Canada Catalogue 98-311-X2011003. Retrieved from, http://www12.statcan.gc.ca/census-recensement/2011/as-sa/98-311-x/98-311x2011003_1-eng.cfm.
- Statistics Canada (2012b). Morris No. 312, Saskatchewan and Division No. 11, Saskatchewan (Catalogue no. 98-316-XWE). Census Profile. *2011 Census*. Ottawa: Statistics Canada. Retrieved from http://www12.statcan.gc.ca/census-recensement/2011/dp-pd/prof/in dex.cfm?Lang=E

- Statistics Canada. (2012c). Watrous, Saskatchewan (Code 4711053) and Saskatchewan (Code47) (table). Census Profile. 2011 Census. Statistics Canada Catalogue no. 98-316-XWE. Ottawa. Released October 24, 2012.http://www12.statcan.gc.ca/census-recensement/2011/dppd/ prof/index.cfm?Lang=E
- Statistics Canada. (2008). Aboriginal identity population by age, median age and sex, 2006counts, for Canada, provinces and territories. Ottawa, ON: Statistics Canada. Retrieved from, http://www12.statcan.ca/census-recensement/2006/dp-pd/hlt/97-558/ pages/page.cfm?Lang=E&Geo=PR&Code=01&Table=1&Data=Count&Sex=1&Age=1&StartRec=1&Sort=2&Display=Page
- Statistics Canada. (2007). Watrous, Saskatchewan (Code 4711053) (table). 2006 Community Profiles. 2006 Census. Statistics Canada Catalogue no. 92-591-XWE. Ottawa. Released March 13, 2007. http://www12.statcan.ca/censusrecensement/2006/ dppd/prof/92-591/index.cfm?Lang=E
- Statistics Canada (2003a). Aboriginal peoples of Canada: A demographic profile. Ottawa, ON: Statistics Canada. Retrieved from, http://www12.statcan.ca/english/census01/products/ analytic/companion/abor/contents.cfm
- Statistics Canada (2003b). Aboriginal Peoples Survey 2001 Initial Findings: Well-being of he non-reserve Aboriginal Population. Catalogue No. 89-589-XIE (Report). Retrieved from, http://www5.statcan.gc.ca/bsolc/olc-cel/olc-cel?cat no=89-589-X&CHROPG=1&lang=eng
- Statistics Canada. (1999). A portrait of seniors in Canada. Retrieved from, http://www5.statcan.gc.ca/bsolc/olc-cel/olc-cel?catno=89-519-X&CHROPG=1&lang=eng.
- Town of Watrous. (2007). *Town of Watrous*. Retrieved from http://www.townofwatrous.com/index.htm
- Town of Watrous. (2012) *Town of Watrous.* Retrieved from http://www.watrousmanitou.com/ DrivingDirections1.pdf
- Turcotte, M., & Schellenberg, G. (2006). A portrait of seniors in Canada. Ottawa, ON: Statistics Canada, 89-519-XIE. Retrieved from, http://www.statcan.gc.ca/pub/89-519-x/89-519-x2006001eng.pdf
- Watrous Manitou Marketing Group. (2011). *Welcome to Watrous and ManitouBeach!* Retrieved from http://www.townofwatrous.com/attractions.htm
- Wilson, K., Rosenberg, M.W., & Abonyi, S. (2011). Aboriginal peoples, health and healing approaches: The effects of age and place on health. *Social Science & Medicine*, 72(3), 355-364.

Appendices

Table 1a

Watrous Population by Age Category

2006 & 2012

Age Category	2006	2012
0-14	323	351
15-19	153	112
20-64	1,102	1,162
65+	485	470
TOTAL	2,063	2,095

Source: Saskatchewan Ministry of Health (2012). *Covered population 2012*. Retrieved from http://www.health.gov.sk.ca/covered-population-2012; Saskatchewan Ministry of Health (2006). *Covered population 2006*. Retrieved from http://www.health.gov.sk.ca/covered-population-2012; Saskatchewan Ministry of Health (2006). *Covered population 2006*. Retrieved from http://www.health.gov.sk.ca/covered-population-2012; Saskatchewan Ministry of Health (2006). *Covered population 2006*.

Table 1b

Watrous Population by Gender and Age Category

2006 & 2012

Age Category	2006		tegory 2006 2012		.2
	Males	Females	Males	Females	
0-14	162	161	187	164	
15-19	79	74	52	60	
20-64	559	543	594	568	
65+	200	285	202	268	
TOTAL	1,000	1,063	1,035	1,060	

Source: Saskatchewan Ministry of Health (2012). *Covered population 2012*. Retrieved from http://www.health.gov.sk.ca/covered-population-2012; Saskatchewan Ministry of Health (2006). *Covered population 2006*. Retrieved from http://www.health.gov.sk.ca/covered-population-2012; Saskatchewan Ministry of Health (2006). *Covered population 2006*. Retrieved from http://www.health.gov.sk.ca/covered-population-2012; Saskatchewan Ministry of Health (2006). *Covered population 2006*. Retrieved from http://www.health.gov.sk.ca/covered-population-2006

Table 2a

Saskatchewan Population by Age Category

2006 & 2012

Age Category	2006	2012
0-14	192,365	207,098
15-19	77,716	72,803
20-64	585,490	653,810
65+	147,660	157,239
TOTAL	1,003,231	1,090,950

Source: Saskatchewan Ministry of Health (2012). *Covered population 2012*. Retrieved from <u>http://www.health.gov.sk.ca/covered-population-2012</u>; Saskatchewan Ministry of Health (2006). *Covered population 2006*. Retrieved from <u>http://www.health.gov.sk.ca/covered-population-2006</u>

Table 2b

Saskatchewan Population by Gender and Age Category

2006 & 2012

Age Category	2006		ge Category 2006 2012		12
	Males	Females	Males	Females	
0-14	98,332	94,033	105,712	101,386	
15-19	39,849	37,867	37,331	35,472	
20-64	294,852	290,638	331,671	322,139	
65+	64,341	83,319	70,477	86,762	
TOTAL	497,374	505,857	545,191	545,759	

Source: Saskatchewan Ministry of Health (2012). *Covered population 2012*. Retrieved from http://www.health.gov.sk.ca/covered-population-2012; Saskatchewan Ministry of Health (2006). *Covered population 2006*. Retrieved from http://www.health.gov.sk.ca/covered-population-2012; Saskatchewan Ministry of Health (2006). *Covered population 2006*. Retrieved from http://www.health.gov.sk.ca/covered-population-2012; Saskatchewan Ministry of Health (2006). *Covered population 2006*.